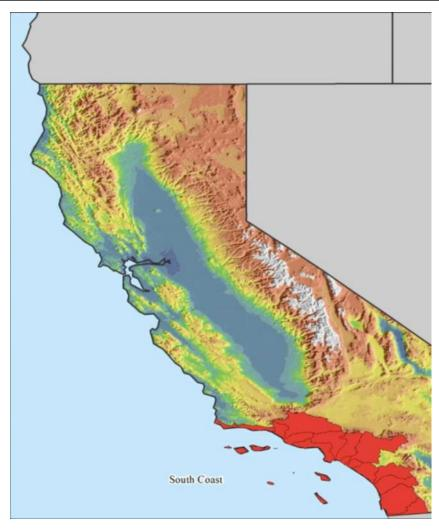
U.S. Fish & Wildlife Service

Arcata Fisheries Technical Series Report TR 2022-47

Regional Implementation Plan for Measures to Conserve Pacific Lamprey (*Entosphenus tridentatus*), California – South Coast Regional Management Unit

Josh Boyce, Damon H. Goodman, Stewart B. Reid



U.S. Fish and Wildlife Service Arcata Fish and Wildlife Office 1655 Heindon Road Arcata, CA 95521 (707) 822-7201

MAPCH 3, 18.9

August, 2022





Funding for this study was provided by the U.S. Fish and Wildlife Service's Pacific Southwest Region Fish and Aquatic Habitat Program Office, with additional support provided by the Arcata Fish and Wildlife Office.

Disclaimer: The mention of trade names or commercial products in this report does not constitute endorsement or recommendation for use by the Federal Government.

The Arcata Fish and Wildlife Office Fisheries Program reports its study findings through two publication series. The **Arcata Fisheries Data Series** was established to provide timely dissemination of data to local managers and for inclusion in agency databases. The **Arcata Fisheries Technical Reports** publishes scientific findings from single and multi-year studies that have undergone more extensive peer review and statistical testing. Additionally, some study results are published in a variety of professional fisheries journals.

This plan was developed as part of the Pacific Lamprey Conservation Initiative using information collected through: (1) regional stakeholder meetings hosted from 2009-2014, (2) subsequent discussions with various stakeholders, and (3) the authors' experience. New information, as it becomes available, will be incorporated into subsequent revisions of this plan and posted on the U.S. Fish and Wildlife Service Arcata Fish and Wildlife Office website.

key words: Pacific Lamprey, Conservation Measures, Natureserve, Limiting Factors

The correct citation for this report is:

Boyce, J., Goodman, D.H. and S.B. Reid. 2022. 2015. Regional Implementation Plan for Measures to Conserve Pacific Lamprey (Entosphenus tridentatus), California - South Coast Regional Management Unit. U.S. Fish and Wildlife Service. Arcata Fish and Wildlife Office, Arcata Fisheries Technical Report Number TR 2022-47, Arcata, California

Table of Contents

page
Acknowledgementsiv
Acronym Listv
Introduction
Regional Conservation Strategy
Implementation Planning - Methodology4
South Coast RMU - Status and distribution of Pacific Lamprey9
South Coast RMU - Threats and Limiting Factors to Pacific Lamprey
Implementation Plan – South Coast RMU
Literature Cited
Appendices
List of Figures
Figure 1. Map of seven California Regional Management Units (RMUs)7
Figure 2. Map of stakeholder meetings, workshops and site visits which informed the development of the South Coast implementation plan
Figure 3. Map of the South Coast Regional Management Unit (RMU) and its watersheds (4 th field HUCs).
Figure 4. Matilija Dam is the current extent of anadromy on Matilija Creek and is located 16 miles upstream from the Ventura River estuary
Figure 5. The relatively pristine habitat in the Sespe River canyon and perennial pool habitat within the canyon (inset)
Figure 6. Dense algal blooms are common in many South Coast streams
Figure 7. The Los Angeles River at Griffith Park during the end of summer in an extremely dry year (October 2014)
Figure 8. Surveying for Pacific Lamprey in off channel habitat of the lower Santa Anna River
Figure 9. A perennial reach of the Santa Margarita River at the San Diego State Ecological Reserve
List of Tables
page
Table 1. Population status, maximum threat level and NatureServe ranks for Pacific Lamprey in the South Coast RMU
Table 2. Principal threat rankings, maximum threat level and NatureServe risk ranks for Pacific Lamprey within the South Coast RMU

Acknowledgements

The California Lamprey Conservation Team gratefully acknowledges the numerous individuals who participated in the South Coast RMU and local stakeholder meetings and/or provided data, information and insight on the Pacific Lamprey in California, including:

Affiliation	Individual
California Department of Fish and Wildlife	Russell Barabe
Chumash Tribe	Jason Weiner
Ojai Valley Land Conservancy	Brian Starke
Orange County Water District	Bonnie Johnson
	Melody Aimar
Pala Band of Mission Indians	Kurt Broz
	Shasta Gaughen
	Heidy Brow
San Diego Trout	Allen Greenwood
San Diego State Ecological Reserve	Pablo J. Bryant
Santa Barbara Land Conservancy	John Warner
Santa Monica Mountains RCD	Jenna Krug
	Rosi Dagit
Haitad Watan Canaamyatian District	Steve Howard
United Water Conservation District	Murray McEachron
U.S. Fish and Wildlife Service	Jacob (Jake) Martin
	Brian Hobbs
	Chris Dellith
	Jeff Phillips
Community, San Luis Rey and Sta. Margarita	Linda Pardy

Acronym List

BIA Bureau of Indian Affairs
BLM Bureau of Land Management

CalTrans California Department of Transportation CDFW California Department of Fish and Wildlife

DO Dissolved oxygen

EPA Environmental Protection Agency

ESA Endangered Species Act

FERC Federal Energy Regulatory Commission

FY Fiscal Year

GIS Geographic Information System HUC Hydrologic Unit Code (USGS)

IUCN International Union for Conservation of Nature

MOA Memorandum of Agreement

mtDNA Mitochondrial DNA

NMFS National Marine Fisheries Service (NOAA)

NOAA National Oceanographic and Atmospheric Administration

P.G.&E Pacific Gas and Electric Company

PLCI Pacific Lamprey Conservation Initiative

RKM River Kilometer RM River Mile

RMU Regional Management Unit

SWCD Soil and Water Conservation District

USACE U.S. Army Corp of Engineers USBR U.S. Bureau of Reclamation

USFS U.S. Forest Service

USFWS U.S. Fish and Wildlife Service

USGS U.S. Geological Survey

WQ Water quality

Page intentionally blank.

Regional Implementation Plan for Measures to Conserve Pacific Lamprey (Entosphenus Tridentatus), California - South Coast Regional Management Unit

Josh Boyce¹, Damon H. Goodman ² and Stewart B. Reid ³

¹ U.S. Fish and Wildlife Service Arcata Fish and Wildlife Office 1655 Heindon Road, Arcata, California <u>Josh Boyce@fws.gov</u>

² California Trout 701 S. Mt. Shasta Blvd., Mount Shasta, CA 96067 DGoodman@CalTrout.org

> ³Western Fishes 2045 East Main Street Ashland, OR, 97520 WesternFishes@AshlandCreek.net

Introduction

Pacific Lamprey, *Entosphenus tridentatus*, were historically widely distributed from Mexico north along the Pacific Rim to Japan. They are culturally important to indigenous people throughout their range, and play a vital role in the ecosystem: cycling marine nutrients, passing primary production up the food chain as filter feeding larvae, promoting bioturbation in sediments, and serving as food for many mammals, fishes and birds. Recent observations of substantial declines in the abundance and range of Pacific Lamprey have spurred conservation interest in the species, with increasing attention from tribes, agencies, and others.

In 2003 the U.S. Fish and Wildlife Service (USFWS) was petitioned by 11 conservation groups to list four species of lamprey in Oregon, Washington, Idaho, and California, including the Pacific Lamprey, under the Endangered Species Act (ESA) (Nawa et al. 2003). The USFWS review of the petition indicated a likely decline in abundance and distribution in some portions of the Pacific Lamprey's range and the existence of both long-term and proximate threats to this species, but the petition did not provide information describing how the portion of the species' petitioned range (California, Oregon, Idaho, and Washington) or any smaller portion is appropriate for listing under the ESA. The USFWS was therefore unable to define

a listable entity based on the petition and determined Pacific Lamprey to be ineligible for listing (USFWS 2004).

It is the USFWS's strategy to improve the status of lampreys by proactively engaging in a concerted conservation effort. This collaborative effort, through the development and implementation of the Pacific Lamprey Conservation Initiative (PLCI) initiated in 2004, will facilitate opportunities to address threats, restore habitat, increase our knowledge of Pacific Lamprey, and improve their distribution and abundance in the United States portion of their range. The approach of the PLCI is to use the best scientific and empirical information available to assess current issues affecting the viability of Pacific Lamprey throughout its range in the western United States, to resolve knowledge gaps that limit our ability to conserve the species and to identify the specific conditions that must be addressed in order to conserve both regional and local populations. This document reviews risks identified in the Assessment and Template for Conservation Measures in California (Goodman and Reid 2012, USFWS 2018, Boyce and Reid 2022) and updates earlier implementation plans (Goodman and Reid 2015), including completed, ongoing and proposed implementation actions to aid in conservation of the species. These documents do not represent analyses required by the Endangered Species Act to determine if a species is warranted for listing as a threatened or endangered.

The Assessment and Template for Conservation Measures in California includes introductory chapters describing the overall assessment and conservation strategy of the PLCI, general biology of and threats to Pacific Lamprey, and methodology. Successive chapters focus on Pacific Lamprey in the California Region as a whole and in seven specific geographic subregions (Regional Management Units - RMU's) within California. Each RMU is further examined at the watershed level, using 4th field Hydrologic Unit Code watersheds (HUC). Habitat conditions, population status and threats are evaluated for each HUC. The demographic information and identified threats were then used to qualitatively assess the relative risks of extirpation for Pacific Lamprey within each HUC using a NatureServe Assessment Model.

Implementation Plans

We use the combined results of viability and threats assessments in the California Assessments, review of available literature, site visits, the authors' experience with lampreys and discussions with stakeholders to develop implementation plans for each of seven RMU's (Figure 2, Appendix A); identifying conservation efforts, knowledge gaps and implementation projects that we believe will reduce risks to Pacific Lamprey within each RMU and its HUCs, thereby promoting conservation and management of the species range-wide.

Regional Conservation Strategy

The California regional conservation strategy uses the combined results of the viability and threats assessments in the 2012, 2018 and 2022 California Assessments to develop implementation plans for each Regional Management Unit (RMU). These

plans will identify specific conservation efforts, knowledge gaps and key implementation projects that we believe will reduce risks to Pacific Lamprey within each of California's seven RMU's and their component HUC watersheds, thereby promoting the conservation and management of Pacific Lamprey both locally and range-wide. They are intended to provide a tool to managers and conservation biologists to guide conservation efforts, prioritize projects, and monitor progress. Ultimately, the various subregional plans will be incorporated into a regional plan for the whole of California and coordinated with implementation efforts in other regions.

Our current understanding of the biology and conservation needs of the Pacific Lamprey is relatively limited. Unlike western salmonids, which have long commercial management histories and have been extensively studied, little attention has been given to Pacific Lampreys in the past. Therefore, key conservation needs include the incorporation of lampreys into existing conservation and restoration projects, education of stakeholders and the general public, as well as filling major gaps in our basic understanding of their life history, distribution, behavior, habitat utilization and sensitivity to environmental factors such as temperature, flow regimes, and eutrophication. Nevertheless, it is also a primary goal of this implementation strategy to move forward with prioritized on-the-ground projects and recognized conservation needs that can be rapidly addressed over the next five year to directly benefit Pacific Lamprey. Crucial to the success of this strategy is the collaboration of multiple and diverse stakeholders working together proactively to promote the conservation of a keystone species integral to the health and ecological function of western rivers. Both the Conservation Assessments and Implementation Plans are intended as living documents that will be updated as we develop new information and understanding of lamprey conservation status and as implementation progresses. Already, many of the proposed implementation projects from earlier plans have been initiated or are well underway. It is our goal to continue this progress.

Implementation Planning - Methodology

The initial phase of this implementation planning was assessment of population status and identification of threats within individual 4th field Hydrologic Unit Code watersheds (HUCs) through the 2012, 2018 California Assessment process (Goodman and Reid 2012, USFWS 2018). These results are incorporated into the implementation plans, where they serve to prioritize populations of particular concern and specific threats that need to be addressed by proposed implementation actions. The results of the 2012, 2018 and updated 2022 California Assessments are summarized herein, but the Assessments contain additional detail and background for the reader, including introductory chapters describing the overall assessment and conservation strategy of the PLCI, general biology of and threats to Pacific Lamprey, and methodology. Successive chapters focus on Pacific Lamprey in California as a whole and in specific geographic subregions, describing conditions, population status and threats at the watershed level. The demographic information and identified threats were then used to qualitatively assess the relative risks of extirpation for

Pacific Lamprey within each watershed using a NatureServe Assessment Model (see Reid and Goodman (2012; USFWS 2018, Boyce and Reid 2022).

Collaborative stakeholder discussions and site visits were held in each HUC to seek out local experience, conservation concerns and suggestions for information needs and conservation actions (see Figure 2 and Appendix A for stakeholder discussions and workshops). Outreach and information gatherings included multiple stakeholder discussions or workshops and included over 200 different stakeholders. Stakeholder discussions also provided an opportunity to increase collaboration, raise general awareness and promote participation in lamprey conservation, as well as to inform the PLCI team of ongoing conservation actions in local watersheds.

The development of specific information needs and actions to be incorporated into the present implementation plan was guided by the 2012, 2018 and 2022 threat assessments and drew upon various sources of information, including review of available literature, site visits, the authors' experience with lampreys across California and discussions with local stakeholders. For each recognized threat, actions were developed that would specifically address that threat, or would provide information needed for further assessment and development of mitigation measures. Final development of proposed actions incorporated the results of stakeholder meetings, workshops, ongoing conversations with stakeholders and local biologists, site visits, and the experience of the PLCI team. The principal goal of the implementation plans is to identify specific conservation efforts, knowledge gaps and key implementation projects that we believe will reduce risks to Pacific Lamprey within each RMU and its component watersheds (HUC). However, there were also certain conservation efforts that are universal within the RMU, and often the broader region as well. These include outreach, education coordination and incorporation of lampreys into existing aquatic conservation efforts, as well as basic research into aspects of lamprey life-history that directly relate to their conservation needs.

All proposed actions and conservation needs were entered into an implementation database that incorporates:

- 1) Information on the threat addressed,
- 2) Description of the action and its rationale,
- 3) Scale and location of the action,
- 4) Prioritization factors,
- 5) Feasibility factors,
- 6) Additional benefits of the project, and
- 7) General status and details of the project.

Actions are grouped into the following categories:

- 1) Assessment assessment of potential threats or project needs.
- 2) Coordination including, outreach, collaboration and incorporation of lampreys into existing conservation efforts.
- 3) Research information needs that directly relate to their conservation needs or are needed to assess general threats.

- 4) Survey/monitor distribution of lampreys, suitable habitat, monitor populations or mapping of point threats (e.g. diversions, barriers).
- 5) Instream/on-the-ground projects

See Appendix B for specific fields and details of the database structure.

Prioritization of conservation actions is facilitated through the implementation database by inclusion of separate factors that may guide selection of individual projects. Priorities will be influenced by such factors as the specific needs of Pacific Lamprey in an area (region or HUC), the level of threat addressed (scale, scope or severity), habitat gained, specific funds available, capabilities of participants, and stakeholder or program goals. Therefore, actions in the database were not prioritized explicitly, allowing for flexibility to accommodate a broad suite of applications. Instead, a framework is provided with a series of factors ranked independently that may contribute to a prioritization scheme. Factors evaluated for each action include the scope, scale and severity of threats addressed, effectiveness in addressing the threat, and quantity of habitat gain. These factors may be used in combination to guide strategic conservation measures in a variety of implementation scenarios.

The implementation database is intended as a living document that evolves with our understanding of threats to Pacific Lamprey, their conservation needs and the status of specific conservation projects. It is intended to provide a tool to managers and conservation biologists to address the specific needs of Pacific Lamprey, guide conservation efforts, prioritize projects and monitor progress. See Appendix C for proposed implementation tasks and contact information.



Figure 1. Map of seven California Regional Management Units (RMUs).

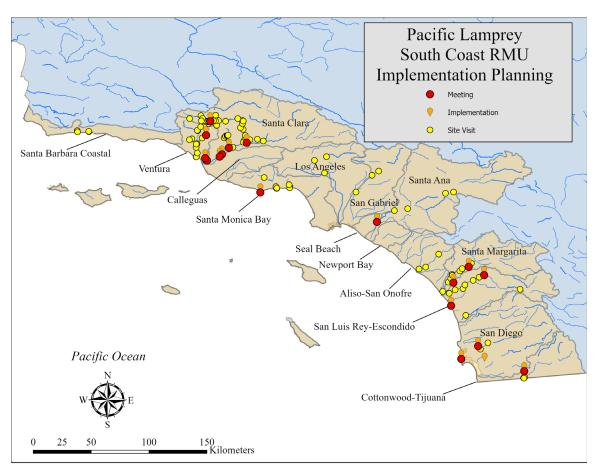


Figure 2. Map of stakeholder meetings, workshops and site visits which informed the development of the South Coast implementation plan.

South Coast RMU - Status and distribution of Pacific Lamprey

The South Coast Subregion includes all drainages from Point Conception south to the Mexican border, including the Ventura-San Gabriel, Santa Ana and Laguna-San Diego coastal USGS accounting units (Figure 3). It includes 18 watersheds (4th field HUCS), ranging from 233 - 4,403 km2 (Table 1). The subregion occupies the Southern California Mountain and Southern and Central Californian Chaparral / Oak Woodlands ecoregions.

Historical Range Extent

Pacific Lamprey are assumed to have been distributed historically in most, if not all, the larger South Coast drainages, based on available habitat and lack of natural barriers. Historical records of lampreys exist from the following rivers: Ventura, Santa Clara, Malibu, Los Angeles, San Gabriel, Santa Ana, Santa Margarita, and San Luis Rey. However, it is not known how abundant specific populations were, or if there was cyclical variability in populations due to climatic conditions. Southern California approaches the southern natural distribution of Pacific Lamprey in freshwater (Río Santo Domingo, Baja California), and abundances may have been naturally lower in the arid southern HUCs, but except in the Santa Clara for the 1990s (see below), we have no records of population abundance before recent declines and loss of these populations.

Many smaller coastal streams (< 100km drainage area) in California are not currently occupied, and there is evidence that there may be a natural tendency of lamprey to avoid smaller coastal drainages south of San Francisco Bay (Reid and Goodman 2015; unpub. data). This may have been the case prior to the 1950s as well (Shapovalov and Taft 1954; Swift and Howard 2009).

Current Occupancy

As recently as 2018, Lamprey were absent in all drainages south of Point Conception (Reid and Goodman 2016; 2020). However, in 2019-20, ammocoetes were found in the Santa Margarita River for the first time since last documented in 1940 (Reid and Goodman unpub. data). In recent year, a few adult lamprey have also been documented in the Ventura, Santa Clara and Santa Ana rivers (Reid and Goodman 2020). However, no ammocetes (indicative of successful reproduction) were encountered with surveys in 2018-2020 (Reid and Goodman unpub. data).

California South Coast RMU HUCs

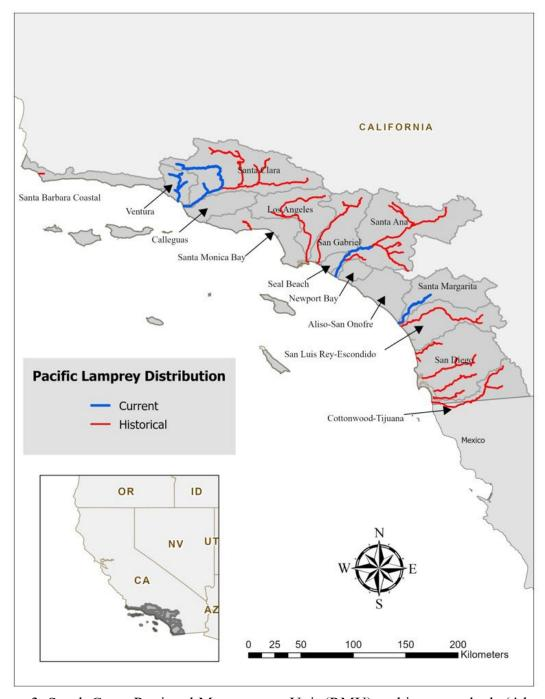


Figure 3. South Coast Regional Management Unit (RMU) and its watersheds (4th field HUCs), with current and historical distribution of Pacific Lamprey in 4th order and higher streams (Reid and Goodman 2017). Recent discovery of ammocoetes in the Santa Margarita and observations of adult lamprey in the Ventura and Santa Ana rivers demonstrate some range expansion southwards since 2018 (Reid and Goodman 2020).

Table 1. Conservation Status Ranks and Population demographics in the 4th Field watersheds (HUC) in the CA South Coast Region. HUCs isolated by impassable dams, desiccated, or unoccupied. based on recent surveys are indicated as Believed extinct (SH). HUCs thought to have been historically unoccupied are included for reference. NatureServe ranks: SX, Extinct; SH, Believed extinct; S1 - Critically imperiled, S2 - Imperiled, S3 - Vulnerable, S4 - Apparently secure, and S5 - Secure. HUCs with historical records of Pacific Lamprey are asterixed (*). Note that historical and current occupancies are linear stream distances (4th order and above), reflecting improved distribution data since the 2012 Assessment. Adapted from the 2018 Assessment (USFWS 2019); note an updated assessment is expected in late 2022.

Watershed	Status Rank	Historical Occupancy (km)	Current Occupancy (km)	Ratio Current/ Historical	Population Size (adults)	Short- Term Trend (Decline)
Santa Barbara Coastal	SH	7	-	0	Extinct	100%
Ventura *	S1	74	-	0.01	Unknown	100%
Santa Clara *	S1	423	-	0.01	Unknown	100%
Calleguas	-	0	-	0	-	-
Santa Monica Bay	SH	20	-	0	Extinct	100%
Los Angeles *	SH	159	-	0	Extinct	100%
San Gabriel *	SH	124	-	0	Extinct	100%
Seal Beach	-	0	-	0	-	-
San Jacinto	-	0	-	0	-	-
Santa Ana *	S1	357	-	0.01	Unknown	100%
Newport Bay	-	0	-	0	-	_
Aliso-San Onofre	-	0	-	0	-	-
Santa Margarita *	S2	83	40	0.5	Unknown	?
San Luis Rey- Escondido *	SH	118	-	0	Extinct	100%
San Diego	SH	227	-	0	Extinct	100%
Cottonwood-Tijuana	SH	99		0	Extinct	100%

Ratio of Current Occupancy to Historical Range Extent

As a result of no recent observations of Pacific Lamprey ammocoetes, the ratio of current to historical habitat is zero in most South Coast HUCs. The Santa Margarita River is the only drainage currently recognized to hold a reproductive population. The entire drainage has not been surveyed, but surveys in 2020 found ammocoetes 40 km upstream from the mouth (Reid and Goodman, unpub. data).

Population Size

Population size (adults) in the subregion, similar to all other areas, is poorly understood and has generally not been monitored. The Santa Clara, an exception, was monitored from 1991 to 2006 at the Freeman Diversion, with the highest count of 908 adults at the fish ladder in 1994 (Chase 2001, Swift and Howard 2009). However, these counts were highly variable in period and protocol of monitoring, so counts were conservative. Active monitoring of the Santa Clara drainage is continuing, including extensive surveys in 2014 (Reid 2015), in order to determine whether lampreys return to reestablish the population. In 2019-20, ammocoetes were found in the Santa Margarita River for the first time since documented in 1940 (Reid and Goodman unpub. data). A few adult lamprey have also been documented in the Ventura, Santa Clara and Santa Ana rivers (Reid and Goodman 2020). However, no ammocetes (indicative of successful reproduction) were encountered with surveys in 2018-2020 (Reid and Goodman unpub. data).

Barring recolonization, all available information indicates that Pacific Lamprey are functionally absent in the remaining South Coast HUCs at this time. Continued monitoring of key drainages will be necessary to determine if they recolonize.

Short Term Trend

The limited historical monitoring of adult migrations makes any quantification of population trends impossible. Even the Santa Clara, apparently the strongest historical population, has declined from a viable population in the 1990s to apparent absence in the last decade (Reid 2015).

NatureServe Risk Ranks

All South Coast HUCs have NatureServe risk ranks of Extinct (SX) or Possibly Extinct (SH). See discussion of threats below.

South Coast RMU - Threats and Limiting Factors to Pacific Lamprey

Threats and limiting factors to Pacific Lamprey in the South Coast RMU are provided in Table 2 for the principal five threats, also discussed below. The remaining threat categories were either of low risk throughout the RMU or were not considered in this assessment as a whole due to lack of information (see discussion under Goodman and Reid 2012, Chap. 4 - California Regional Summary: Small Population Size, Disease, Lack of Awareness, Ocean Conditions, and Climate

Change). Populations in all HUCs are subject to metapopulation declines caused by regional threats outside the watershed.

Summary

Currently, Pacific Lampreys appear to have disappeared from or be functionally absent in most South Coast HUCs, except for the Santa Margarita and occasional observations of adults in the Ventura, Santa Clara and Santa Ana rivers. Therefore, this subregion was assessed for threats that would prevent lampreys from recolonizing or affect populations were they to become reestablished. The principal threats to lampreys in southern California are obstructed passage, dewatering of streams due to the extensive use of water for agricultural and urban purposes, as well as natural aridity, and poor water/habitat quality, primarily associated with higher temperatures and low or seasonal flows. Recolonization of southern HUCs may be influenced by multiple factors, including the absence of resident lamprey populations to provide ammocoete pheromones attractive to migrating adults, low adult numbers that reduce the probability of encounter with potential mates, low attraction flows during extended drought, and unresolved oceanic conditions, including an altered prey base.

Passage (dams, culverts, water diversions, tide gates, other barriers)

Passage was ranked as a major threat in scope and severity) in most larger drainages of the RMU, and elsewhere was generally represented by minor obstructions such as culverts, road crossings and channelized reaches. Notable exceptions were the Santa Margarita and San Luis Rey rivers, and many of the larger rivers had lower reaches that might still provide some suitable habitat. Passage in the Santa Clara River is impeded by a diversion dam (Freeman Diversion; United Water Conservation District) 10 miles from the estuary with substantial passage (upstream and downstream) issues that are currently under review and mitigation as part of a habitat conservation plan (United Water Conservation District). However, lampreys have historically passed the diversion dam in some numbers and it does not represent a complete barrier. Two principal tributaries, Santa Paula and Piru creeks, have dams; however, neither has historical records of lamprey, and the Santa Paula does not contain substantial upstream habitat (Reid 2015). Piru Creek has not been assessed for potential habitat suitability upstream of the dam. Sespe Creek, the principal Santa Clara tributary with historical lamprey occupancy, is unimpeded. In the Ventura Basin, Matilija Dam blocks substantial potential habitat that was apparently occupied historically. Removal of the dam is under consideration by local stakeholders. The two southernmost HUCs (San Diego and Cottonwood-Tijuana) have large impassable mainstem dams that block any suitable habitat were lampreys to attempt to recolonize.

Dewatering and Stream Flow Management (reservoirs, water diversions, instream projects)

Southern California is naturally arid and the extensive use of water for agricultural and urban purposes further exacerbates the adverse conditions in local streams. Low

Table 2. NatureServe risk ranks, maximum threat level and principal threat rankings for Pacific Lamprey within the South Coast RMU, grouped by major drainages. HUCs isolated by impassable dams, desiccated, or unoccupied based on recent surveys are indicated as Believed extinct (SH). HUCs with historical records of Pacific Lamprey are asterixed (*). HUCs thought to have been historically unoccupied are included for reference. NatureServe ranks: SX, Extinct; SH, Believed extinct; S1, Critically imperiled, S2, Imperiled, S3, Vulnerable, S4 Apparently secure, and S5. Maximum threat ranks: X, Extinct due to dams (prior to 1985); and A to H, substantial and imminent threat to unthreatened. Individual threat rankings for Scope and Severity: 1 to 4, Insignificant to High; U = Unknown Secure. Adapted from the 2018 Assessment (USFWS 2019); note an updated assessment is expected in late 2022.

SOUTH COAST				Individual T	hreats (Sco	pe - Seve	rity)
Watershed	Risk Rank	Maximum Threat	Passago	e Dewatering /Flow	Stream Degradation		Predation
Santa Barbara Coastal *	SH	A	3 - 3	2 - 2	1 – 1	3 - 2	2 - 1
Ventura *	S 1	A	3 - 4	3 - 3	3 - 2	3 - 2	2 - 1
Santa Clara *	S 1	A	4 - 3	4 - 3	1 - 1	3 - 2	3 - 1
Calleguas	-	-	-	-	-	-	-
Santa Monica Bay *	SH	A	3 - 4	2 - 2	1 - 1	4 - 4	3 - 1
Los Angeles *	SH	A	4 - 4	4 - 3	3 - 4	4 - 4	3 - 1
San Gabriel *	SH	A	3 - 4	4 - 3	3 - 4	3 - 3	3 - 1
Seal Beach	-	-	-	-	-	-	-
Santa Ana *	S 1	A	3 - 4	3 - 4	3 - 4	3 - 3	3 - 1
Newport Bay	-	-	-	-	-	-	-
Aliso-San Onofre	-	-	-	-	-	-	-
Santa Margarita *	S2	A	2 - 2	4 - 3	2 - 2	3 - 3	3 - 1
San Luis Rey-Escondido *	SH	A	2 - 2	4 - 3	2 - 2	3 - 3	3 - 1
San Diego	SX	X	4 - 4	-	-	-	-
Cottonwood-Tijuana	SX	X	4 - 4	4 - 4	-	-	-

flows in lower reaches except during periodic storm events limit access to migrating adults and can prevent emigrating juveniles from reaching the sea. At times, flows are insufficient to open sand bars at the mouths of some rivers, completely blocking passage. Alternatively, some systems have benefited from streamflow management, such as water imports, creating artificially perennial conditions and opportunities for conservation (e.g. Santa Margarita).

Stream and Floodplain Degradation (channelization, loss of side channel habitat, scouring)

Many Southern California streams are highly modified and often denuded or channelized in urban areas. Nevertheless, there remains considerable habitat in most HUCs that would be relatively suitable for lampreys.

Water Quality (Water temperature, chemical poisoning and toxins, accidental spills, chemical treatment, sedimentation, non-point source)

Southern California, as a major agricultural and urban area, has numerous water quality issues with contaminants; however, the effects on local lamprey populations has not been evaluated. However, higher water temperatures, low flow conditions, eutrophication, high algal density and associated dissolved oxygen problems, especially in sediments occupied by ammocoetes were ranked as major threats to potential habitat for lampreys and resulted in high threat ranks for most HUCs.

Predation

Non-native predatory fishes are present in most southern California HUCs. Nevertheless, while there is certainly predation on larval and juvenile lampreys by introduced centrarchids (bass and sunfish) and catfishes, they have generally occupied the system since the late 1800s and were not considered to be a major threat to lamprey populations.

Small Population Size

Small effective population size was ranked as a substantial threat (high scope and severity) in southern populations due to the apparent absence, or extremely low abundance, of ammocoetes in all southern HUCs. Absence of ammocoete pheromones may reduce attraction of migrating adult Pacific Lampreys into the drainage, hindering reestablishment of the population. Extremely low adult numbers reduce the probability of encounter with potential mates if an adult does enter the drainage.

Implementation Plan - South Coast RMU

This plan is intended to identify conservation efforts, knowledge gaps and implementation projects that will reduce risks to Pacific Lamprey within the South Coast RMU and its component HUCs, thereby promoting the conservation and management of the species range-wide. A summary of the plan is provided below, with details available in the Implementation Database (Appendix C).

General conservation needs within the South Coast RMU:

Within the South Coast RMU there are some general conservation needs that pertain to all HUCs. These include coordination efforts (outreach, education, and incorporation of lampreys into existing aquatic conservation efforts or streamflow management strategies), as well as basic research into aspects of lamprey life-history that directly relate and are applicable to their conservation needs region-wide, as

well as development of appropriate conservation measures (e.g. passage). There are also common needs for population monitoring (document recolonization), habitat assessments, barrier mapping, streamflow management approaches to benefit lampreys and consideration of reintroduction strategies.

Coordination:

As in most of the region, the lack of awareness, understanding and consideration of lampreys by the general public, resource managers and restoration projects in the South Coast RMU has resulted in the conservation needs of Pacific Lamprey being ignored or actively imperiled. A major goal of the PLCI implementation is to increase awareness of Pacific Lamprey, attract more participation by stakeholders and promote consideration of its conservation needs by providing outreach, training and local education to stakeholders, resource managers and community members.

A specific regional focus is proposed for coordination with other passage stakeholders (e.g., USBR, CalTrans, CDFW, USACE, P.G.&E, NMFS and USFWS) to ensure lamprey consideration in existing passage structures, as well as current and future projects. Passage obstruction has been identified as one of the primary threats to Pacific Lamprey region-wide, isolating over 40% of potential anadromous habitat and eliminating the ecological role of Pacific Lamprey in reaches above barriers. Furthermore, active passage programs/projects focusing on salmonids often ignore the needs of, or actively block lampreys due to their design and/or management.

A specific regional focus is also proposed for increasing awareness of adverse impacts caused by surface diversions, groundwater pumping and nutrient inputs by agricultural activities in the South Coast RMU. Unregulated water withdrawals reduce flows in or even fully dry up both mainstems and smaller tributaries. Even short term loss of surface flow is lethal to ammocoete and over summering adult populations, resulting in the local loss of up to eight year classes. Higher temperatures caused by lower flows and increased nutrient loading promoting algal blooms in mainstem rivers further degrade habitat used by over-summering adults and ammocoetes, who cannot tolerate anoxic sediments. In some South Coast drainages, loss of surface flow may prevent emigrating juveniles from reaching the ocean and results in major mortality events.

General research needs:

Passage: Although passage obstruction is identified as a primary threat to Pacific Lamprey region-wide, there is limited information on how lampreys move past barriers or how to design instream structures to facilitate lamprey passage. Therefore, a number of basic research goals will investigate and develop designs or management approaches for passage at culverts, low-head dams or weirs, and fish ladders. Other projects include investigation of entrainment risk from small-scale (< 4") unscreened pumping stations and development of downstream passage/screening criteria for ammocoetes and emigrating juveniles. General survey and assessment of potential instream barriers (including low-head dams, diversions and road crossings) is recommended for all HUCs to assess and prioritize local conservation needs related

to lamprey passage and/or entrainment.

Streamflow management: Streamflow conditions in many South Coast RMU streams have been highly modified by large storage dams and significant diversions. Streamflow is managed primarily to supply water for agriculture or human consumption with substantial deviation from historical conditions. Pacific Lamprey migrations rely on environmental cues inherent to natural streamflow conditions that may not be lacking due to management approaches (Goodman et al. in press). Streamflow at management should be assessed in South Coast RMU drainages in respect to Pacific Lamprey life history strategies. In addition, research is needed to develop approaches for incorporating Pacific Lamprey life history needs into streamflow management.

Reintroduction: The loss of Pacific Lamprey from their southern range suggests the need for consideration of active reintroduction to historically occupied habitat, as is occurring in the Columbia River Basin. Therefore, consideration of effective strategies and methods for reintroducing lampreys is a regional need for the Southern California RMU. Possible approaches may include translocation of adults, translocation of multiple age-classes of ammocoetes, local hatchery rearing, or use of attractant pheromones. Reintroduction would require a careful evaluation and planning effort and also involve stakeholder collaboration, community outreach, habitat assessment for selection of suitable reintroduction sites and long-term monitoring.

Ammocoete habitat: Ammocoetes during their 5-7 year instream development are highly dependent on the habitat provided by fine sediments. We know little about fine-scale habitat selection by ammocoetes, nor about the effect of sediment conditions on ammocoete populations or system carrying capacity. Therefore, a number of basic research goals will investigate sediment habitat needs of ammocoetes, the role of temperature and dissolved oxygen levels in sediment habitat quality, the impact of eutrophication and associated algal blooms on sediment conditions, and mitigation measures for use during in-water projects to reduce mortality of ammocoetes.

Adult holding habitat: Many adult lamprey hold over during the summer/winter and spawn the following spring. Observations of dead adults in summer months, outside the expected spawning period, indicate that high water temperatures and low dissolved oxygen (DO) may seriously impact adult survival during the holding period. Research is proposed to determine thermal and DO tolerances for adult lamprey during summer holding period.

Distribution and population dynamics: Due to our currently limited understanding of the specific historic distribution and population dynamics of Pacific Lamprey in the South Coast RMU, we recommend assessment of historic records and potential habitat (i.e., rearing, spawning and adult holding) to determine potential areas of concern should lamprey return to southern California. Although these surveys are common to all HUCs, they are specified individually for each in the database due to

differences in threat level, stakeholders and project development, and to facilitate progress monitoring within HUCs.

Implementation needs and proposed projects:

Below are brief summaries of principal implementation needs and proposed projects in each of the South Coast HUCs. Details are available in the Implementation Database.

- General description and significance of HUC
- Major threats
- Major implementation focus/projects
- Additional implementation projects and goals

Santa Barbara Coastal * - The Santa Barbara Coastal HUC is composed of numerous small coastal watersheds draining relatively arid coastal hills from Point Conception to just north of the Ventura River. A number of these streams have suitable habitat, but most of the streams are so small that they probably did not contain lampreys in the past (Reid and Goodman, in prep.). The two largest drainages are Jalama (66 km²) and Gaviota (52 km²) creeks. Goleta Slough in Santa Barbara area drains a total of 135 km²; however, it is split between various small drainages with the largest, Atascadero, only about 51 km². Channelization, urbanization and agriculture in the Goleta drainages exacerbate naturally arid conditions. Arroyo Hondo (36 km²), although small, is managed as a nature reserve by Santa Barbara Land Trust and contains a small natural population of Rainbow Trout, Onchorhynchus mykiss.

An anecdotal Pacific Lamprey record exists in Jalama Creek, a known historical steelhead stream just north of Point Conception (Swift et al. 1993; Swift and Howard 2009). On March 15, 2000, Brad Lundberg, foreman of Jalama Creek Ranch, remembered an "old timer" (87 years old in 2000) who fished for steelhead near the railroad trestle at the upper end of the lagoon on lower Jalama Creek and occasionally observed "eels" that were probably adult Pacific lampreys. These observations were most likely in or before the 1960s.

The principal goals for this HUC are to raise awareness in the local community, so that if they encounter lamprey people will recognize the significance, and will avoid project designs that would impede or adversely impact lampreys were Pacific Lamprey to attempt to return, especially in the larger drainages.

Ventura * - The Ventura River drainage contained Pacific Lamprey as recently as 2005 (Swift and Howard 2009). The mainstem contains perennial reaches, in part sustained by treatment water in the lower section, and seasonally dry reaches, particularly during drought years. Groundwater withdrawals further reduce surface flow in the lower reaches. The upper reaches of the mainstem and major tributaries (Coyote and Matilija creeks) are perennial and support Rainbow Trout populations.

The principal goals for this HUC are to provide access to the upper reaches past two currently impassable dams (Figure 4; Casitas on Coyote Creek and Matilija on Matilija Creek), to explore management measures that will maintain continuous flow in the mainstem Ventura River and lower San Antonio Creek, and to raise awareness in the local community, so that if people encounter lampreys they will recognize the significance, and will avoid project designs that would impede or adversely impact lampreys were Pacific Lamprey to attempt to return.

Santa Clara * - The Santa Clara River contained Pacific Lamprey as recently as 2006 and had a substantial population in the 1990's (Chase 2001; Swift and Howard 2009). However, extensive recent surveys in the drainage did not encounter lampreys (Reid 2015). The mainstem naturally contains both perennial reaches and seasonally dry reaches, particularly during drought years. Groundwater withdrawals further reduce surface flow in the lower reaches. The principal lamprey habitat is in the extensive and relatively undisturbed Sespe drainage and the perennial reach of the Santa Clara River in the vicinity of the Santa Paula bridge (12th Street). The principal constraint to lampreys in the drainage is the Freeman Diversion, which obstructs the mainstem at RM 11 and diverts water to recharge the groundwater basin. Operations affect flow timing and magnitude in the mainstem down to the mouth, the timing and



Figure 4. Matilija Dam is the current extent of anadromy on Matilija Creek and is located 16 miles upstream from the Ventura River estuary. This 168 ft tall dam is being considered for removal and would increase the extent of anadromy for Pacific Lamprey and Steelhead, as well as provide more natural streamflow regime. Photo taken by Anthony Plascencia of the Ventura County Star.

duration of estuary open periods, upstream passage by adults, and possible entrainment of outmigrants. Additional passage barriers exist in smaller tributaries upstream of the Freeman Diversion (e.g. Santa Paula Creek). However, these tributaries contain less suitable and extensive habitat than Sespe Creek. The Piru Drainage is mostly blocked by the impassable Santa Felicia Dam (200' tall). Potential upstream lamprey habitat has not been assessed. The Santa Clara Drainage, due to its recent support of a relatively substantial population of Pacific Lamprey, extensive habitat and lack of major anthropogenic changes in habitat conditions (Sespe Creek), is considered a keystone drainage for Pacific Lamprey in southern California and has potential for either natural recolonization or a reintroduction of Pacific Lamprey (Figure 5).

The principal goals for this HUC are to provide access to the Sespe Drainage past the Freeman Diversion and to develop appropriate flow management procedures to ensure viable conditions in the mainstem for upstream and downstream passage through the migration corridor below the diversion to the mouth. As a keystone drainage, the Santa Clara is also proposed for monitoring to detect natural recolonization and development of a reintroduction strategy. Additional projects include assessment and modification of passage barriers in Santa Paula Creek, assessment of potential habitat in the upper Piru Drainage, and raising awareness in



Figure 5. The relatively pristine habitat in the Sespe River canyon and perennial pool habitat within the canyon (inset). Although currently devoid of Pacific Lamprey, this drainage recently supported populations and could again in the future.

the local community, so that if they will avoid project designs that would impede or adversely impact lampreys were Pacific Lamprey to return and if people encounter lampreys they will recognize the significance.

Calleguas - The Calleguas HUC is primarily composed of small coastal plain streams and arid uplands with extensive urban and agricultural impacts. Do its character, the HUC is not thought to have supported Pacific Lamprey in the recent past, and there are no historical records of Pacific Lamprey. Therefore, the principal goals for this HUC are to raise awareness in the local community, so that if people encounter lampreys they will recognize the significance, and will avoid project designs that would impede or adversely impact lampreys were Pacific Lamprey to attempt to colonize.

Santa Monica Bay * - The Santa Monica Bay HUC is composed of numerous small coastal watersheds draining relatively arid coastal hills from Point Mugo to just north of the Los Angeles River. A number of these streams have suitable habitat, but most are so small that they probably did not contain lampreys in the past (Reid and Goodman, in prep.). The four largest drainages are Big Sycamore (55 km²), Malibu (285 km²), Topanga (51 km²) and Ballona (340 km²) creeks. Of these, Malibu Creek has the greatest potential to support lampreys. Big Sycamore does not appear to contain sufficient perennial reaches. Topanga Creek has some suitable perennial habitat and supports Rainbow Trout as well as other native fishes; however, it is relatively high gradient and at the lower drainage size limit for Pacific Lamprey south of San Francisco Bay. Ballona Creek and its tributaries are highly channelized and urbanized, exacerbating naturally arid conditions. The only historical records of Pacific Lamprey for this HUC are from Malibu Creek (as recently as 1993; Swift and Howard 2009) and an adult from near the mouth of Ballona Creek, possibly on the coast (Hyperion) in 1916 (museum specimen LACM-3).

Malibu Creek * - The principal goals for this HUC are to enhance conditions in Malibu Creek to facilitate natural recolonization by Pacific Lamprey, including removal of Ringe Dam, as well as flow and water quality management to promote oxygenated sediments for rearing ammococetes and over summering adults (Figure 6). Additional, HUC-wide goals are to raise awareness in the local community, so that if people encounter lampreys, they will recognize the significance, and will avoid project designs that would impede or adversely impact lampreys were Pacific Lamprey to attempt to return, especially in the larger drainages.

Los Angeles * - Pacific Lamprey have not been detected in the Los Angeles River since 1925. The entire basin is highly modified and urbanized, with the lower 25 miles of the river constrained to a concrete channel. Nevertheless, there is a ten mile reach of soft-bottom from I-5 to the Griffith Park area that has some potential to support Pacific Lamprey were they to reach it (Figure 7). The primary local constraints are associated with water quality in this reach.



Figure 6. Dense algal blooms are common in many South Coast streams. Algal blooms likely result in low dissolved oxygen concentrations in substrates that may be detrimental for rearing lamprey ammocoetes and holding adults. Rosi Dagit (Resource Conservation District of the Santa Monica Mountains) discusses the conservation opportunities on the bank of Malibu Creek.

The principal goals for this HUC are to incorporate lamprey needs into the LA River revitalization and restoration planning (US Army Corps of Engineers and City of Los Angeles), focusing on the 10 mile "soft-bottom" reach and ensuring passage up the lower river. Additional, HUC-wide goals are to raise awareness in the local community, so that if people encounter lampreys, they will recognize the significance, and will avoid project designs that would impede or adversely impact lampreys were Pacific Lamprey to attempt to return to the mainstem.

San Gabriel * - Pacific Lamprey have not been detected in the San Gabriel River since 1945, prior to construction of the extensive system of flood control dams and basins. The entire basin is highly modified and urbanized, with the lower 21 miles of the river below the Whittier Narrows Dam (impassable) unobstructed but highly channelized. This reach is the only accessible habitat in the drainage.

The principal goals for this HUC are to incorporate lamprey needs into the management of the lower river and to raise awareness in the local community, so that if they encounter lampreys they will recognize the significance, and to avoid project designs that would impede or adversely impact lampreys were Pacific Lamprey to attempt to return to the mainstem.




Figure 7. The Los Angeles River at Griffith Park during the end of summer in an extremely dry year (October 2014). Ground water recharge results in perennial streamflow in this reach and opportunities to support Pacific Lamprey. This reach will be subject to a large-scale restoration effort aimed at improving riverine habitats and water quality.

Seal Beach - The Seal Beach HUC is primarily composed of small coastal plain streams and arid uplands with extensive urban and agricultural impacts. Due to its character, the HUC is not thought to have supported Pacific Lamprey in the recent past, and there are no historical records of Pacific Lamprey. Therefore, the principal goals for this HUC are to raise awareness in the local community, so that if people encounter lampreys they will recognize the significance, and will avoid project designs that would impede or adversely impact lampreys were Pacific Lamprey to attempt to colonize.

Santa Ana * - Adult Pacific Lamprey have occasionally been recorded in the Santa Ana River as recently as 2017, subsequent to construction of the extensive system of flood control dams and basins, unfortunately all were dead and no ammocoetes have been found (Reid and Goodman 2020; unpub. data). The Prado Dam, at about RM 31, blocks access to the upper drainage. The lower reach, though accessible, is highly modified and urbanized, with the lower 31 miles of the river below the Prado Dam unobstructed but channelized (Figure 8). This reach is the only accessible habitat in the drainage.

The principal goals for this HUC are to incorporate lamprey needs into the management of the lower river and to raise awareness in the local community, so that if people encounter lampreys, they will recognize the significance, and will avoid project designs that would impede or adversely impact lampreys were Pacific Lamprey to attempt to return to the mainstem. Flow management to avoid channel desiccation will also be critical to maintaining long-term rearing habitat.



Figure 8. Surveying for Pacific Lamprey in off channel habitat of the lower Santa Ana River. Pacific Lamprey occurred in the Santa Ana as recently as 1991 however, none have been detected since.

Newport Bay - The Newport Bay HUC is primarily composed of small coastal plain streams and arid uplands with extensive urban and agricultural impacts. Due to its character, the HUC is not thought to have supported Pacific Lamprey in the recent past, and there are no historical records of Pacific Lamprey. Therefore, the principal goals for this HUC are to raise awareness in the local community, so that if people encounter lampreys, they will recognize the significance, and will avoid project designs that would impede or adversely impact lampreys were Pacific Lamprey to attempt to colonize.

Aliso-San Onofre - The Aliso-San Onofre HUC is composed of coastal watersheds draining relatively arid coastal hills from Newport Bay to just north of the Santa Margarita River. A number of these streams may have suitable habitat, but most are

so small or arid that they probably did not contain lampreys in the past (Reid and Goodman, in prep.). The four largest drainages are Aliso (93 km²), San Juan (459 km²), San Mateo (346 km²) and San Onofre (ca. 100 km²) creeks. Due to its character, the HUC is not thought to have supported Pacific Lamprey in the recent past, and there are no historical records of Pacific Lamprey. Therefore, the principal goals for this HUC are to raise awareness in the local community, so that if people encounter lampreys, they will recognize the significance, and will avoid project designs that would impede or adversely impact lampreys were Pacific Lamprey to attempt to return to the mainstem.

Santa Margarita * - Ammocoetes were found in the Santa Margarita River in 2019-20 for the first time since last documented in 1940 (Reid and Goodman unpub. data). The drainage contains suitable habitat in extensive perennial reaches from the mouth to about Temecula, about 50 km up from the mouth, including properties managed by Camp Pendleton Marine Base and the San Diego State Ecological Reserve (Figure 9).

The principal goals for this HUC are to optimize lamprey passage at the Camp Pendleton weir, to assess possible minor barriers (Arizona crossings) further upstream, to incorporate lamprey needs into the management of the lower river and to raise awareness in the local community, so that if people encounter lampreys, they will recognize the significance, and will avoid project designs that would impede or adversely impact lampreys were Pacific Lamprey to attempt to return to the mainstem.

San Luis Rey-Escondido * - This HUC extends from the San Luis Rey in the north to Escondido Creek in the south. Most coastal drainages in the HUC are relatively small and arid. The two largest drainages are the San Luis Rey River (1,451 km²) and Escondido Creek (221 km²). However, historical records of lamprey are limited to the San Luis Rey, where an ammocoete was found in 1997 (Swift and Howard 2009), and three adults were apparently observed near I-15 "a few years later" (Alan Greenwood, pers. com.). The mainstem San Luis Rey contains suitable habitat in perennial reaches from the mouth to about Pala.

The principal goals for this HUC are to assess possible minor barriers in the San Luis Rey and to incorporate lamprey needs into the management of the lower river, as well as raising awareness in the local community throughout the HUC, so that if people encounter lampreys, they will recognize the significance, and will avoid project designs that would impede or adversely impact lampreys were Pacific Lamprey to attempt to return to the mainstem.

San Diego - The San Diego HUC extends from the San Dieguito in the north to the Otay River in the south, just above the border. Pacific Lamprey have never been recorded from this HUC (or the Tijuana HUC to the south), although they have been



Figure 9. A perennial reach of the Santa Margarita River at the San Diego State Ecological Reserve. A good example of habitats in the South Coast RMU that could support Pacific Lamprey.

found 160 miles further south in the Río Santo Domingo. The largest five drainages are the San Diego (1,129 km²), San Dieguito (897 km²), Sweetwater River (572 km²), Otay River (376 km²) and Penasquitos (245 km²) rivers. Mainstem dams obstruct much habitat in the HUC, and poor water quality or intermittent flow impair habitat in the lower reaches. The remaining coastal drainages are generally small, arid and intermittent. Additional impacts include extensive urbanization, poor water quality and water withdrawals.

Cottonwood-Tijuana - The Cottonwood-Tijuana HUC is composed of the extensive Tijuana River drainage, much of which is in México. The lower reaches are heavily urbanized by the city of Tijuana and surrounding communities. All passage is blocked about eleven miles east of Tijuana by the Rodríguez Dam, and the river is fully channelized through the city of Tijuana, where it receives high levels of urban sewage before flowing intermittently to the estuary (Tijuana River National Estuarine Research Reserve). While the Tijuana River may have supported Pacific Lamprey in the past, there are no historical records of Pacific Lamprey. Therefore, due to its character, no specific implementation actions are proposed.

Literature Cited

- Boyce, J. and S.B. Reid. 2022. Pacific Lamprey (*Entosphenus tridentatus*) Assessment and Template for Conservation Measures in California. U.S. Fish and Wildlife Service, Arcata, California. In prep.
- Chase, S.D. 2001. Contributions to the Life History of Adult Pacific Lamprey (Lampetra tridentata) in the Santa Clara River of Southern California. Bull. Southern California Acad. Sci. 100(2), pp. 74-85.
- Goodman, D.H. and S.B. Reid. 2012. Pacific Lamprey (Entosphenus tridentatus) Assessment and Template for Conservation Measures in California. U.S. Fish and Wildlife Service, Arcata, California. 128 pp.
- Goodman, D.H., S.B. Reid, N.A. Som, and W.R. Poytress. In press. The punctuated seaward migration of Pacific Lamprey (Entosphenus tridentatus): environmental cues and implications for streamflow management. Can. J. Fish. Aquat. Sci.
- Luzier, C.W., H.A. Schaller, J.K. Brostrom, C. Cook-Tabor, D.H. Goodman, R.D. Nelle, K. Ostrand and B. Streif. 2011. Pacific Lamprey (Entosphenus tridentatus) Assessment and Template for Conservation Measures. U.S. Fish and Wildlife Service, Portland, Oregon. 282 pp.
- Nakamoto, R.J. and B.C. Harvey. 2003. Spatial, seasonal, and size-dependent variation in the diet of Sacramento pikeminnow in the Eel River, Northwestern California. California Fish and Game 89: 30–45.
- NatureServe. 2009. NatureServe conservation status assessment: rank calculator version 2.0. NatureServe, Arlington, Virginia. Online at www.natureserve.org.
- Nawa, R. K., J. E. Vaile, P. Lind, T. M. K Nadananda, T. McKay, C. Elkins, B. Bakke, J. Miller, W. Wood, K. Beardslee, and D. Wales. 2003. A petition for rules to list: Pacific lamprey (Lampetra tridentata); river lamprey (Lampetra ayresi); western brook lamprey (Lampetra richardsoni); and Kern brook lamprey (Lampetra hubbsi) as threatened or endangered under the Endangered Species Act. January 23, 2003.
- Reid, S.B. 2015. Assessment of occupancy and potential habitat for Pacific Lamprey in the Santa Clara River drainage. Report to United Water Conservation District, Santa Paula CA. 70 pp.
- Reid, S.B. and D.H. Goodman. 2015. Detectability of Pacific Lamprey Occupancy in Western Drainages: Implications for Distribution Surveys. Transactions of the American Fisheries Society. Transactions of the American Fisheries Society 144(2):315-322.
- Reid, S.B. and D.H. Goodman. 2016. Pacific Lamprey in coastal drainages of California: occupancy patterns and contraction of the southern range. Transactions of the American Fisheries Society 145(4): 703-711.
- Reid, S.B. and D.H. Goodman. 2020. Natural recolonization by Pacific Lamprey in a southern California coastal drainage: implications for their biology and conservation. North American Journal of Fisheries Management 40(2): 335-341.

- Shapovalov, L. and A.C. Taft. 1954. The life histories of the Steelhead Rainbow Trout (Salmo gairdneri gairdneri) and Silver Salmon (Oncorhynchus kisutch) with special reference to Waddell Creek, California, and recommendations regarding their management. California Department of Fish and Game, Fish Bulletin No. 98.
- Swift, C.C., T.R. Haglund, M.Ruiz, and R.N. Fisher. 1993. The status and distribution of the freshwater fishes of Southern California. Bull. Southern California Acad. Sci. 92:101-167.
- Swift, C.C., and S.R. Howard. 2009. Current status and distribution of the Pacific Lamprey south of Point Conception, southern coastal California, USA. Pages 269-278 in L. R. Brown, S. D. Chase, M. G. Mesa, R. J. Beamish, and P. B. Moyle, editors. 2009. Biology, management, and conservation of lampreys in North America. American Fisheries Society, Symposium 72, Bethesda, Maryland.
- USFWS (U.S. Fish and Wildlife Service). 2004. 90-Day finding on a petition to list three species of lamprey as threatened or endangered. Federal Register: December 27, 2004 (Volume 69, Number 2) Proposed Rules pages 77158-77167.
- USFWS (U.S. Fish and Wildlife Service). 2018. Pacific Lamprey *Entosphenus tridentatus* assessment. February 1, 2019. USFWS, Washington D.C.

Appendices

Appendix A. Stakeholder implementation meetings, discussions and workshops. For map of implementation site visits, see Figure 2.

Meeting Type	Location	Date
2012 Threat assessment:	Sacramento	1 Sep 2009
	Santa Paula	17 May 2011
	Santa Barbara	18 May 2011
	Agoura Hills	19 May 2011
<u>Lamprey summit</u> :	Portland	20 Jun 2012
2015 Implementation planning:	Ventura	11 Sep 2012
	Ventura	12 Sep 2012
	Santa Paula	10 Jan 2013
	Camarillo	10 Jan 2013
	Ojai	15 Sep 2014
	Pala Reservation	17 Sep 2014
	Pala Reservation	30 Sep 2014
	Temecula	1 Oct 2014
	Ocean Beach	2 Oct 2014
	Carlsbad	2 Oct 2014
Stakeholder Discussions:		
Rainbow Ranch, landowner	upper Sespe Creek	4 Nov 2014
United Water	Freeman	3 Nov 2015
United Water	Freeman	24 Oct 2018
Orange County Vector Control	Riverside	27 Jan 2020
CDFG	San Diego	28 Jan 2020
US Border Patrol	Marron Valley	29 Jan 2020
US Marine Corps	Camp Pendleton	30 Jan 2020

Appendix B. Data fields and criteria / coding used in Implementation tables.

HUC IDENTIFIER

FID - Feature ID ESRI

HUC - USGS Hydrologic Unit Code Levels 1-4

Name - HUC Name (USGS)

THREAT

Threat Category:

- Passage
- Dewatering/Flow
- StreamDegradation
- Water Quality
- Predation
- Population
- Other

Subcategory- depends on threat category

- T_Scope- from Calif. Conservation Assessment (Goodman & Reid 2012)
- T Severity- from Calif. Conservation Assessment (Goodman & Reid 2012)
- T Overall- from Calif. Conservation Assessment (Goodman & Reid 2012)
- Threat- brief description of the threat addressed.

ACTION and RATIONALE

Description- short description of proposed action

Type- type of action proposed

- Assessment assessment of potential threats or project needs.
- Coordination including, outreach, collaboration and incorporation of lampreys into existing conservation efforts.
- Research information needs that directly relate to their conservation needs or are needed to assess general threats.
- Survey/monitor distribution of lampreys, suitable habitat, monitor populations or mapping of point threats (e.g., diversions, barriers).
- Instream on the ground projects
- Rationale- rationale for action or benefit to lampreys
- Habitat gain- in linear miles of suitable habitat
- Adult- lifestage addressed (checked)
- Juv- lifestage addressed (checked)
- Larvae- lifestage addressed (checked)

SCALE and LOCATION

Scale- area impacted or addressed by action:

- Point (Lat/Long)
- Stream
- Mainstem
- Watershed
- HUC
- Basin
- Subregion
- Region CA

Location - description, as specific as possible, depends on scale

Lat - Decimal degrees NAD83 Long - Decimal degrees NAD83

PRIORITIZATION

Scale of threats addressed

4 - Regional: Action addresses threat in >50% of region (action's impact, not

overall threat)

3 - Multi-HUC: Action addresses a threat in multiple HUCs (<50% of region)

2 - HUC: Action addresses a threat in a single HUC

1 - Drainage: Action addresses threat within a drainage, reach or site, w/o

broader impacts

Scope of threats addressed

4 - High: 71-100% of total population, occurrences, or area affected 3 - Medium: 31-70% of total population, occurrences, or area affected 2 - Low: 11-30% of total population, occurrences, or area affected

1 - Insignificant: <10% of total population or area affected

Severity of threats addressed

4 - High: 71-100% degradation or reduction of habitat/habitat function, and/or

71-100% reduction of population within scope

3 - Medium: 31-70% degradation or reduction of habitat/habitat function, and/or

31-70% reduction of population within scope

2 - Low: <30% degradation or reduction of habitat/habitat function, and/or

<30% reduction of population within scope

1 - Unknown or n/a: Severity of threat unknown, or assessment and severity not applicable

Effectiveness of action

4 - High: Removes or causes threat to be insignificant; or provides all

information needed to address threat (ie. Assessments,

Coord., Research, Survey)

3 - Medium: Substantially reduces threat; or provides substantial

information/collaboration

2 - Low: Has some effect on threat, but does not reduce it substantially;

or

provides minimal information/collaboration

1 - Insignificant: Minimally effective or not targeted at a known threat

Feasibility

Technical difficulty

4 - Simple: Utilizes simple technology or readily achievable methods

3 - Moderate: Moderately complex, but utilizes existing technology and standard methods

2 - Difficult: Requires high level of engineering, assessment, development or multiple stakeholder support development

1 - Unfeasible: Not likely to be possible at this time (5 years) due to excessive technical difficulty or complicated economic or political issues

Duration to implement

4 - Short: 0-2 years 3 - Medium: 3-5 years 2 - Long: > 5 years

1 - Extended: extended time frame or perpetual

Readiness

4 - Underway: Already underway or funded

3 - High: Can be initiated in the next two years.

2 - Medium: Could be initiated in the next 3-5 years.

1 - Low: May take five or more years for additional assessment and planning

Cost

4 - Inexpensive: \$ < 10 k 3 - Moderate: \$ 10-50 k 2 - Expensive: \$ 50-250 k

1 - Very Expensive: \$ 250 k - millions

Funding Source

4 - Funded: Funding has been obtained

3 - Identified: Appropriate funding sources identified and likely to

participate

2 - Unspecified: Various appropriate funding sources exist but have not been

selected

1 - Uncertain: Funding is uncertain

Partner participation

4 - High: All potential stakeholders are supportive3 - Medium: Necessary stakeholders are supportive

2 - Low: Additional stakeholders need to be incorporated

1 - Problematic: Necessary stakeholders are not supportive

Prerequisites: Brief description of additional actions needed.

Additional Benefits

Prerequisite for other actions: Is action necessary prior to other implementation actions?

1 - Yes

2 - No

Additional benefits

4 - High: Will have substantial benefits beyond the specific goals of the

action (e.g., outreach, technology, precedent setting)

3 - Medium: Will provide additional benefits to conservation efforts outside

the

drainage

2 - Low: Localized benefits to species or stakeholders
1 - Insignificant: Benefits restricted to action purpose only

Public awareness

4 - High: High public awareness and positive outreach benefit

3 - Medium: Increased stakeholder awareness and benefit outside of action

area

2 - Low: Unlikely to come to attention of public outside action area
1 - Insignificant: Will probably not be noticed by anyone except those carrying

out the action

<u>Status</u>

Status

- 'No status'
- Proposed
- Funded
- Underway
- Ongoing
- Completed

Work in Progress: Brief description of current work underway or completed

Implementing Entity: Lead entity, and partners
Contact: Primary contact for threat or action

Cost: Approximate

Funding Source: Current or potential
Funds available: Percent (%) of total cost

Stakeholders: Involved/effected parties - not necessarily implementer or

funder

Appendix C. Proposed implementation tasks and needs - South Coast

The Implementation Database is intended as a living document that will be updated as we develop new information and improve our understanding of lamprey conservation status and as implementation progresses and the status of individual projects changes. A current version of the Implementation Database is maintained at the Arcata USFWS Field Office. Interested stakeholders can contact us either for electronic access to the implementation database, to provide updated information or to recommend additional projects.

Please contact: Josh Boyce, Supervisory Fish Biologist USFWS Arcata Fish and Wildlife Field Office 1655 Heindon Road, Arcata, CA, 95521 707-825-5193 (office), josh boyce@fws.gov

Appendix D. Proposed implementation tasks and needs - South Coast. Listed items include tasks and needs that are general to the state, as well as specific to individual HUC's within the South Coast RMU.

HUC	Threat Category	Subcategory	Action Description	Type	Status
REGIONAL					
Statewide	Dewatering/ Flow	Dewatering	Investigate ammocoete responses to fluctuating hydrographs.	Research	Ongoing
Statewide	Other	Dredging	Assess dredging impacts to lampreys in California, focusing on the lower Sacramento and San Joaquin rivers.	Assess.	Underway
Statewide	Other	Habitat	Investigate the role of beavers in lamprey life history.	Research	Ongoing
Statewide	Other	Lack of awareness	Provide outreach, training and local education to stakeholders, resource managers and community members.	Coord.	Ongoing
Statewide	Other	Lack of Coordination	Establish Lamprey Working Groups, including active stakeholders.	Coord.	Ongoing
Statewide	Passage	Culverts	Determine how lampreys move through culverts and what culvert characteristics limit passage.	Research	Completed
Statewide	Passage	Culverts	Develop passage criteria for assessments in California Fish Passage Database (PAD).	Research	Completed
Statewide	Passage	Dams, small	Develop design criteria for instream structures encountered by adult lampreys.	Research	Ongoing
Statewide	Passage	Entrainment	Determine entrainment risk from small-scale (<4") unscreened pumping stations.	Research	-
Statewide	Passage	Entrainment	Develop downstream passage/screening criteria for ammocoetes and out-migrating juveniles.	Research	Ongoing
Statewide	Passage	Entrainment	Assess potential risks of entrainment and mitigation strategies for ammocoetes and out-migrating juveniles.	Research	Ongoing
Statewide	Passage	Fish Ladders	Coordinate with other passage stakeholders to insure lamprey consideration in existing passage structures, as well as current and future projects.	Coord.	Ongoing
Statewide	Passage	General	Review PAD to provide new/modified field that are informative for lampreys.	Assess.	Completed
Statewide	Passage	General	Hold a Lamprey Passage Workshop to educate stakeholders on lamprey issues and promote sharing of experience, solutions and perspective.	Coord.	Completed

HUC	Threat Category	Subcategory	Action Description	Type	Status
Statewide	Population	Biology	Examine the role ammocoetes play in in-stream concentration of <i>E. coli</i> .	Research	Completed
Statewide	Population	Biology	Evaluate the swimming capability of adult Pacific Lamprey.	Research	Completed
Statewide	Population	Biology	Examine the outmigration of macropthalmia to better understand timing and behavior, especially with relation to environmental cues.	Research	Completed
Statewide	Population	Biology	Examine the role ammocoetes play in stream food webs.	Research	Completed
Statewide	Population	Biology	Determine whether there are individual/population differences in maturity state and timing of in-migrating adult Pacific Lamprey.	Research	Ongoing
Statewide	Population	Distribution	Determine the probably historical range of Pacific Lamprey in California, based on tribal information, post-contact historical records, scientific collections, environmental constraints and natural barriers, as well as evidence from the current distribution.	Research	Completed
Statewide	Population	Distribution	Develop standard methods for ammocoete presence/absence surveys and assess probabilities of detection.	Research	Completed
Statewide	Stream Degradation	Education	Develop ammocoete mitigation measures for use in inwater projects to reduce mortality of ammocoetes.	Research	Ongoing
Statewide	Stream Degradation	Restoration	Assess use and design features from samonid restoration for improvements for lamprey ammocoetes in local restoration projects.	Assess.	-
Statewide	Stream Degradation	Sediment	Determine sediment habitat needs of ammocoetes	Research	Ongoing
Statewide	Stream Degradation	Sediment	Investigate ammocoete habitat needs and ecology.	Research	Ongoing
Statewide	Water Quality	Assessment	Determine impact of eutrophication and associated algal blooms on ammocoetes.	Research	-
Statewide	Water Quality	Assessment	Determine thermal and DO tolerances for adult lamprey during summer holding period.	Research	-
Statewide	Water Quality	Assessment	Determine effects of low DO on ammocoetes in fine-grained depositional rearing habitats.	Research	Ongoing
Statewide	Water Quality	Assessment	Determine effects of temperature on ammocoetes and potential impact of climate change on distribution of Pacific Lamprey	Research	Ongoing
California Coastal	Population	Distribution	Assess historical and current use of small coastal drainages by	Assess.	Completed

HUC	Threat Category	Subcategory	Action Description	Type	Status
			Pacific Lamprey and explore limiting factors that determine distribution.		
California Coastal	Predation	Pinnipeds	Assess impact of pinnipeds on adult lamprey in river mouths	Assess.	Underway
SOUTH COA					
All HUCS	Population	Spawning	Determine mugration timing, spawning locations and timing in principal streams.	Research	Ongoing
Aliso-San Onofre	Passage	Dams, small	Survey of barriers in the mainstems of Aliso, San Juan, San Mateo and San Onofre creeks for lamprey passage issues (see PAD).	Assess.	-
Aliso-San Onofre	Population	Distribution	Carry out distribution surveys to determine distribution and potential habitat in the Aliso-San Onofre HUC.	Survey	-
Calleguas	Population	Distribution	Carry out distribution surveys to determine distribution and potential habitat in the Calleguas HUC.	Survey	-
Cottonwood- Tijuana	Population	Distribution	Carry out distribution surveys to determine distribution and potential habitat in the Cottonwood-Tijuana HUC.	Survey	Ongoing
Los Angeles	Dewatering/ Flow	Flow management	Incorporate lamprey needs into LA River revitalization and restoration planning, focusing on "soft-bottom" reach from Hwy 5 (above the concrete channel) up to the vicinity of Griffith Park/Forest Lawn (ca. 10 mi).	Coord.	-
Los Angeles	Passage	Dams, small	Survey mainstem LA River from mouth upstream through the lower channelized reach to the "soft-bottom" reach (Hwy 5; ca. 25 mi).	Survey/ Monitor	-
Los Angeles	Water Quality	multiple	Incorporate lamprey needs into LA River revitalization and restoration planning, focusing on "soft-bottom" reach from Hwy 5 (above the concrete channel) up to the vicinity of Griffith Park/Forest Lawn (ca. 10 mi).	Coord.	-
San Diego	Population	Distribution	Carry out distribution surveys to determine distribution and potential habitat in the San Diego HUC.	Survey	Ongoing
San Gabriel	Dewatering/ Flow	Flow management	Assess potential lamprey habitat in the lower river and potential modifications that would better address lamprey needs in the lower San Gabriel River (below Whittier Dam).	Assess.	-
San Gabriel	Passage	Dams, large	Assess the Whittier Narrows Dam for lamprey passage and	Assess.	Completed

HUC	Threat Category	Subcategory	Action Description	Type	Status
	,		appropriateness of providing access to the upper reaches of the San Gabriel Drainage.		
San Gabriel	Passage	General	Provide outreach, training and local education to stakeholders, resource managers and community members.	Coord.	Ongoing
San Luis Rey- Escondido	Passage	Dams, small	Survey of barriers in the mainstem below Pala for lamprey passage issues (see PAD). Boulder rip-rap under Douglas and College avenue bridges (PAD #713861, #737279)	Assess.	-
San Luis Rey- Escondido	Passage	Dams, small	Survey of barriers in the mainstem below Pala for lamprey passage issues (see PAD). Culverts in dirt road crossing (PAD#732422)	Assess.	-
San Luis Rey- Escondido	Passage	Dams, small	Survey of barriers in the mainstem below Pala for lamprey passage issues (see PAD). metal structure in channel (PAD#732421)	Assess.	-
San Luis Rey- Escondido	Population	Distribution	Carry out distribution surveys to determine distribution and potential habitat in the San Luis Rey-Escondido HUC.	Survey	Ongoing
Santa Ana	Dewatering/ Flow	Flow management	Assess potential lamprey habitat in the lower river and potential modifications that would better address lamprey needs in the lower Santa Ana River (below Prado Dam).	Assess.	Ongoing
Santa Ana	Passage	Dams, large	Assess the Prado Dam for lamprey passage and appropriateness of providing access to the upper reaches of the Santa Ana Drainage.	Assess.	Completed
Santa Ana	Passage	General	Provide outreach, training and local education to stakeholders, resource managers and community members.	Coord.	Ongoing
Santa Barbara Coastal	Passage	Dams, small	Survey of barriers in mainstem Gaviota Creek for lamprey passage issues.	Assess.	-
Santa Barbara Coastal	Passage	Dams, small	Survey of barriers in mainstem Jalama Creek for lamprey passage issues.	Assess.	-
Santa Barbara Coastal	Passage	Fish ladders	Assess lamprey passage at the Arroyo Hondo fish ladder.	Assess.	-
Santa Barbara Coastal	Population	Distribution	Assess possible causes of apparent historical absence or very low populations in Jalama, Gaviota, Arroyo Hondo and Atascadero creeks.	Assess.	Completed
Santa Clara	Dewatering/ Flow	Flow management	Explore management measures that will maintain continuous	Coord.	Underway

HUC	Threat Category	Subcategory	Action Description	Type	Status
			flow in otherwise intermittent reach of lower Sespe above Santa Clara confluence.		
Santa Clara	Dewatering/ Flow	Flow management	Develop a management plan for the Freeman Diversion that addresses the needs of lampreys.	Coord.	Underway
Santa Clara	Passage	Dams, large	Assess the potential habitat gain for lampreys in the Piru Drainage were passage to be provided at Santa Felicia Dam.	Assess.	-
Santa Clara	Passage	Dams, large	Provide suitable upstream passage for adult lampreys past the Freeman Diversion.	Coord/ Instream	Completed
Santa Clara	Passage	Dams, small	Assess grade control structures in the mainstem Santa Paula and determine modifications that would allow lamprey passage.	Assess.	-
Santa Clara	Passage	Diversions	Provide suitable screening to prevent entrainment of macrophthalmia at the Freeman Diversion and incorporate lampreys into the diversion flow management.	Coord/ Instream	Completed
Santa Clara	Passage	Fish ladders	Assess the Harvey Dam fish ladder and determine modifications that would allow lamprey passage.	Assess.	-
Santa Clara	Population	Distribution	Survey for lampreys in the principal tributaries of the Santa Clara drainage, assess potential habitat and identify monitoring locations.	Survey/ Monitor	Completed
Santa Clara	Population	Distribution	Develop a reintroduction plan for the Santa Clara drainage.	Coord.	Ongoing
Santa Clara	Population	Distribution	Reintroduce lampreys to the Santa Clara drainage, following reintroduction plan.	Coord/ Instream	Ongoing
Santa Clara	Population	Distribution	Develop a monitoring program to monitor ammocoete presence in the Santa Clara drainage.	Survey/ Monitor	Ongoing
Santa Clara	Population	Distribution	Develop a monitoring plan and provide suitable monitoring facilities at the Freeman Diversion to detect the presence of lampreys in the drainage and count adults using the passage facilities.	Coord/ Instream	Underway
Santa Margarita	Passage	Dams, small	Survey of barriers in the mainstem below Temecula for lamprey passage issues (see PAD). Sandia Road crossing (PAD#758614, #758615)	Assess.	Completed
Santa Margarita	Passage	Dams, small	Survey of barriers in the mainstem below Temecula for lamprey passage issues (see PAD). USGS gauge slab below Temecula (PAD#758617)	Assess.	Completed
Santa Margarita	Passage	Dams, small	Removal of barrier footing at Sandia Creek Dr. crossing (PAD	Instream	Underway

HUC	Threat Category	Subcategory	Action Description	Type	Status
	<u> </u>		ID# 758615), replacement with bridge.		
Santa Margarita	Passage	Dams, small	Modification of the Lake O'Neill Diversion Weir to include fishway suitable for lampreys.	Instream	Underway
Santa Margarita	Population	Distribution	Carry out distribution surveys to determine distribution and potential habitat in the Santa Margarita HUC.	Survey	Ongoing
Santa Monica Bay	Passage	Dams, large	Remove the Ringe Dam or provide passage around it.	Instream	Proposed
Santa Monica Bay	Water Quality	multiple	Reduce nutrient loading and increase flows to mix bottom sediments.	Coord.	-
Ventura	Dewatering/ Flow	Flow management	Explore management measures that will maintain continuous flow in mainstem Ventura River and San Antonio Creek.	Coord.	-
Ventura	Passage	Dams, large	Assess the Robles Diversion Dam fish passage facility for lamprey passage and development suitable modification, if appropriate.	Assess.	-
Ventura	Passage	Dams, large	Modify the Robles Diversion Dam fish passage facility for lamprey passage, if needed, based on assessment.	Instream	-
Ventura	Passage	Dams, large	Remove the Casitas Dam or provide passage over it.	Instream	-
Ventura	Passage	Dams, large	Remove the Matilija Dam or provide passage over it.	Instream	Proposed